



NC Drought Management Advisory Council

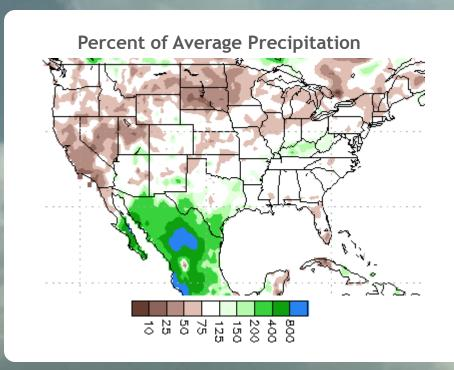
Forecast/Outlook

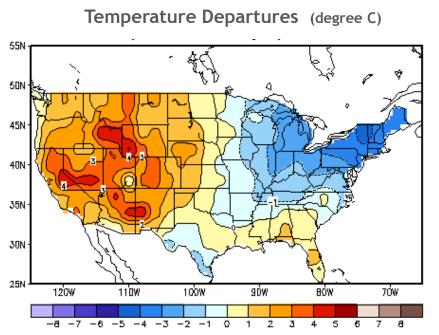
Barrett Smith
National Weather Service
Raleigh, NC
30 April, 2015



U.S. Temperature and Precipitation Departures During the Last 90 Days

End Date: 25 April 2015

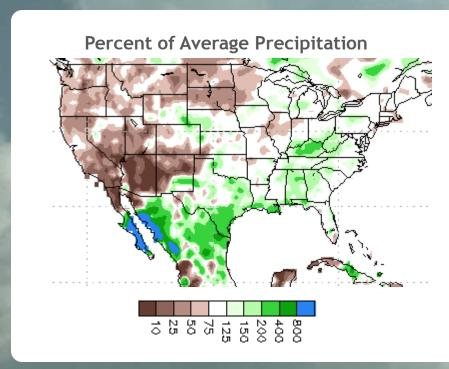


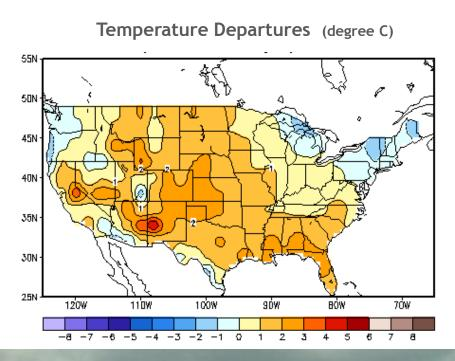


NORR PROPERTY OF COMME

U.S. Temperature and Precipitation Departures During the Last 30 Days

End Date: 25 April 2015






Climate Prediction Center



Past 14-Day Rainfall and Percentage of Normal









North Carolina: Current 7-Day Observed Precipitation Valid at 4/28/2015 1200 UTC - Created 4/29/15 0:29 UTC

Past 7-Day Rainfall and Percentage of Normal

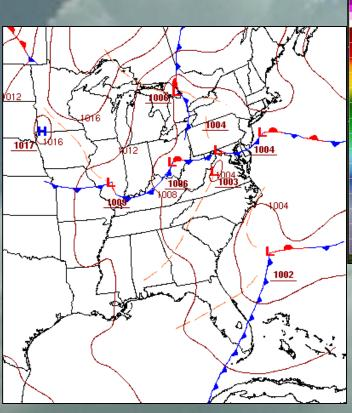







Today



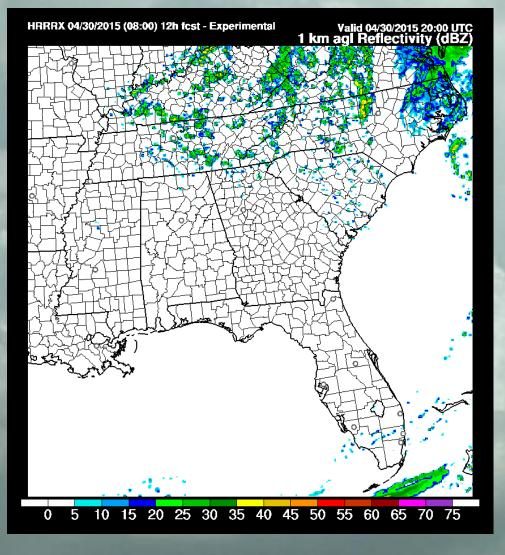






Today

- Few showers today
- Isolated thunderstorms?
- Highs around 70
- Lows around 50

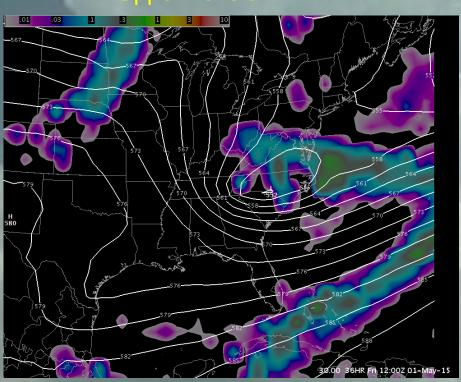


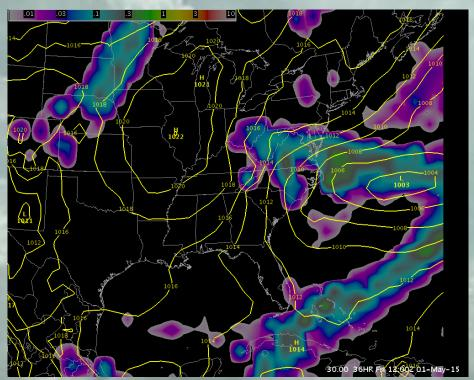



Friday



Upper Levels



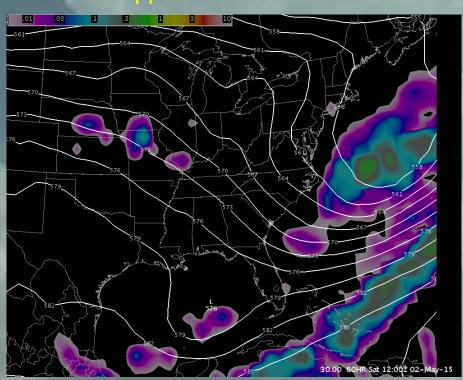


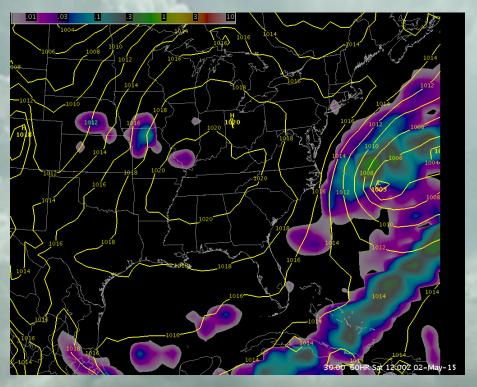



Saturday



Upper Levels



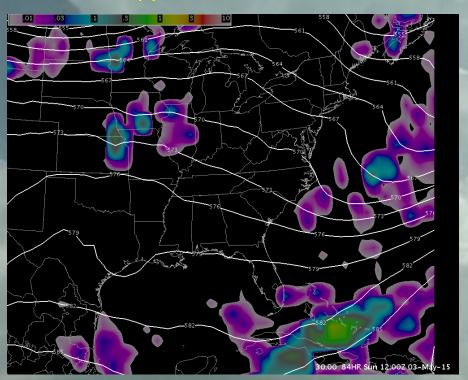


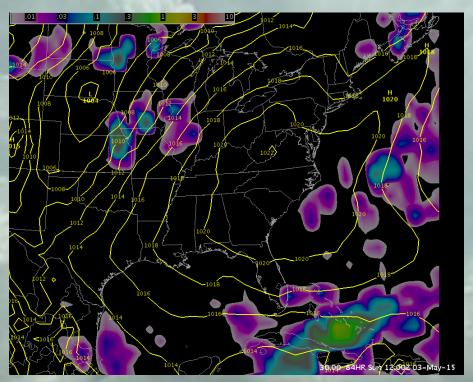


Sunday



Upper Levels



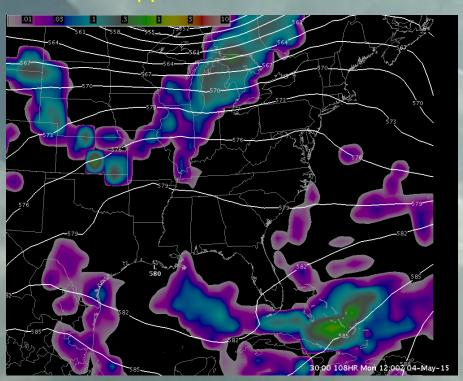


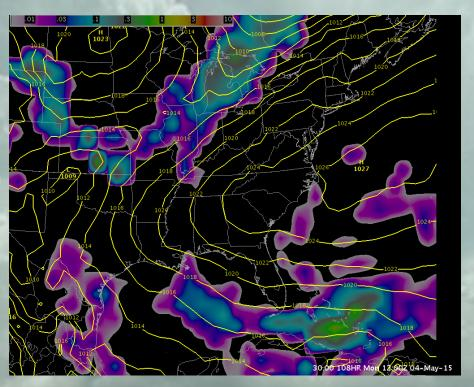



Monday



Upper Levels

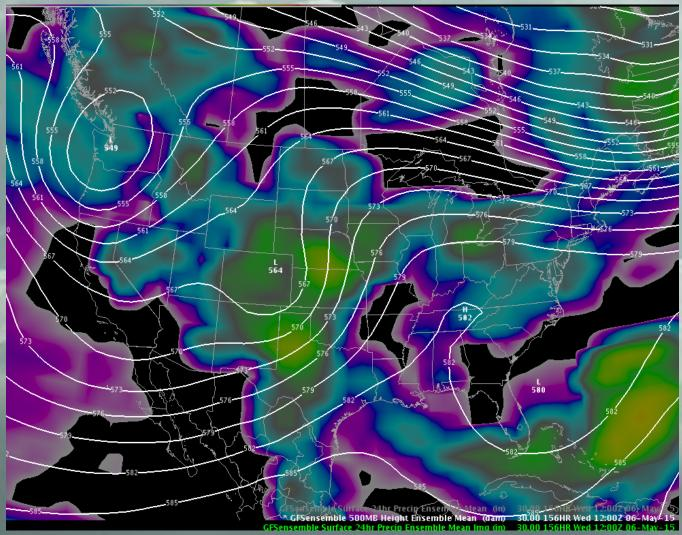






Next Week

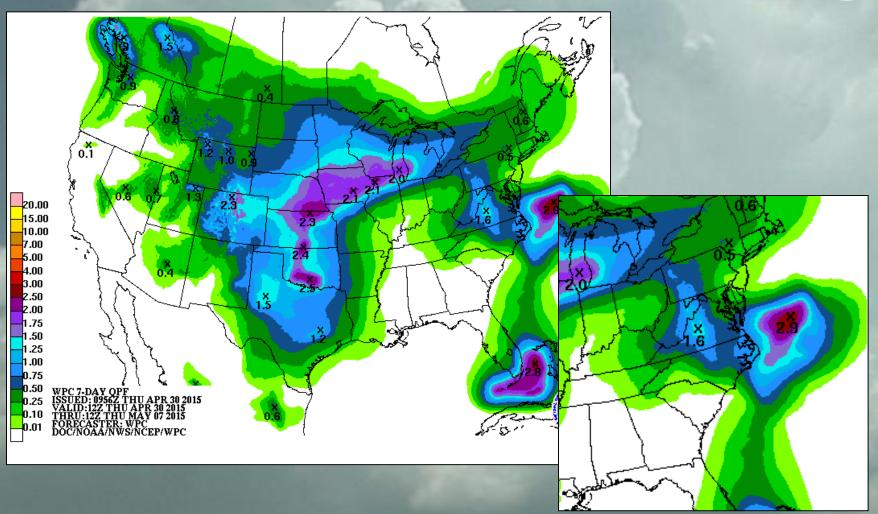






7-Day Forecast Rainfall

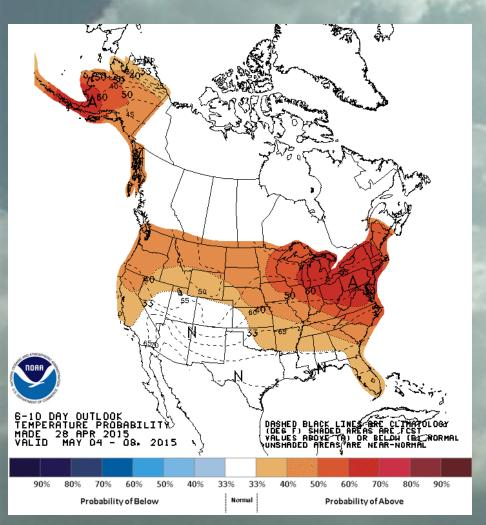


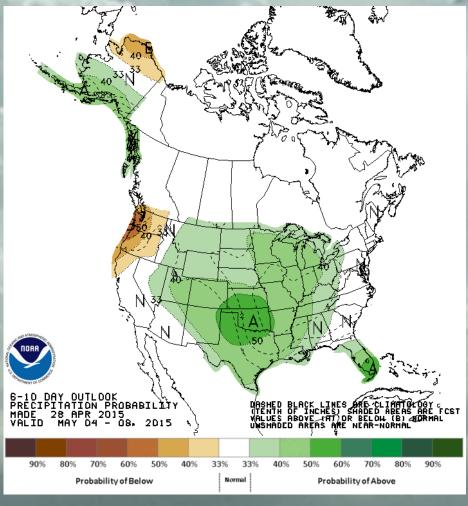




6-10 Day Outlook



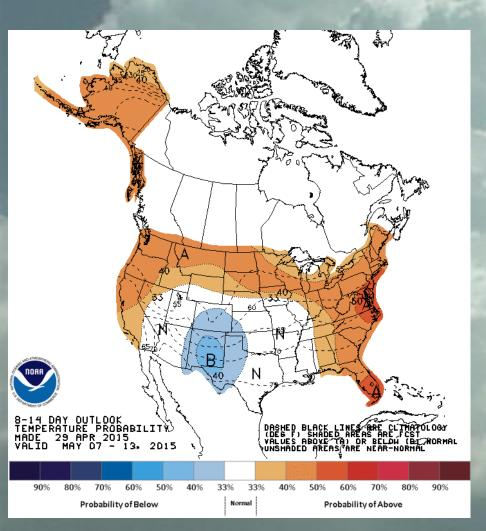


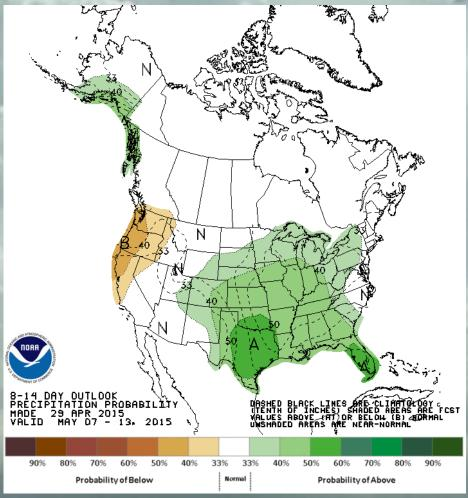




8-14 Day Outlook



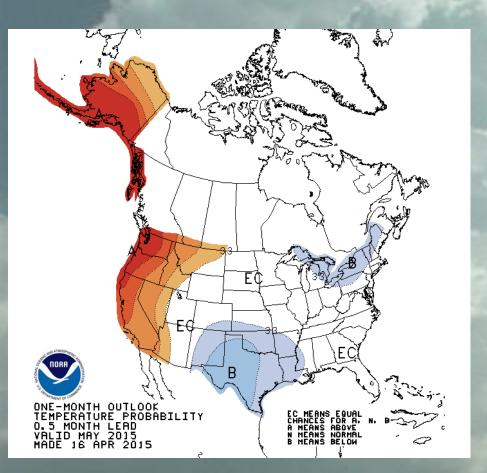


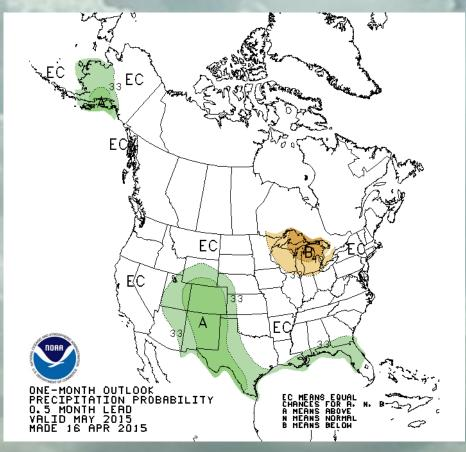




1 Month Outlook



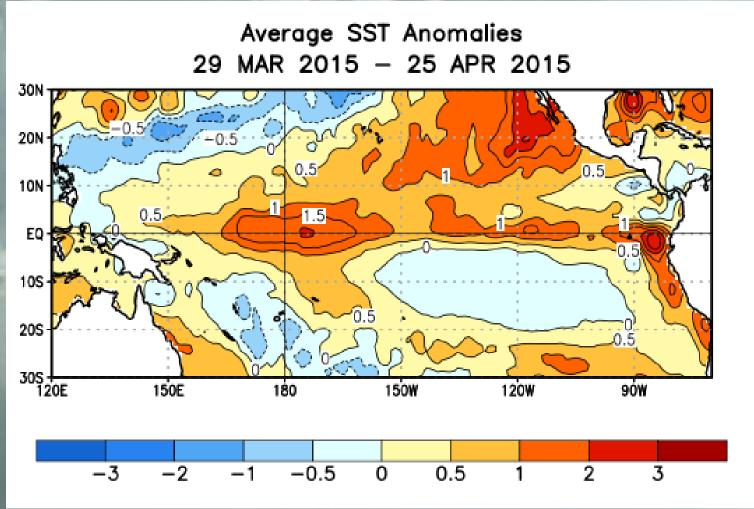






ENSO







Niño Region SST - Departures Recent Evolution



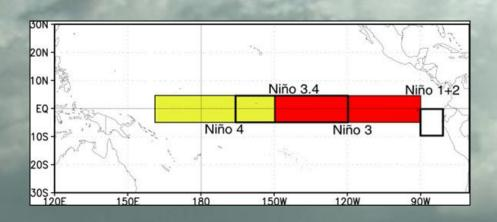
The latest weekly SST departures are:

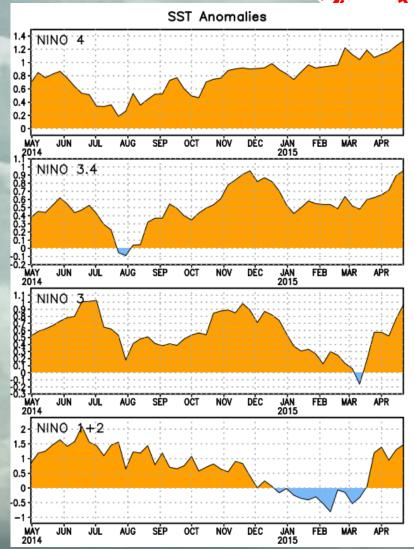
Niño 4 1.3°C


Niño 3.4 1.0°C

Niño 3 1.0°C

Niño 1+2 1.5°C









The majority of the models indicate Niño 3.4 SST anomalies will remain greater than or equal to +0.5C through the end of 2015.

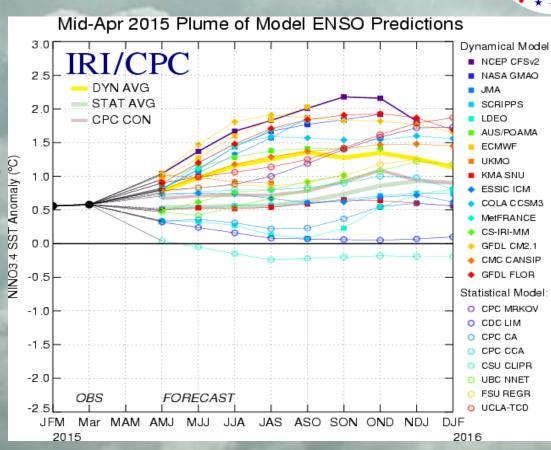


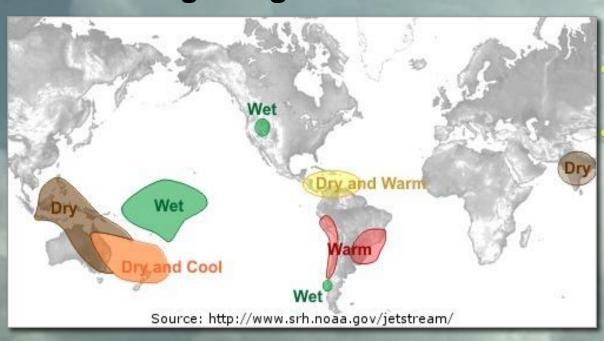
Figure provided by the International Research Institute (IRI) for Climate and Society (updated 14 April 2015).




What does that mean for me?



June through August El Niño Effects



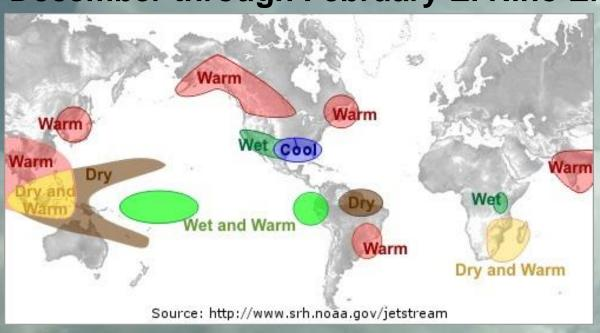
Increased wind shear over Caribbean and Atlantic Can prevent tropical disturbances from developing into hurricanes



What does that mean for me?



December through February El Niño Effects

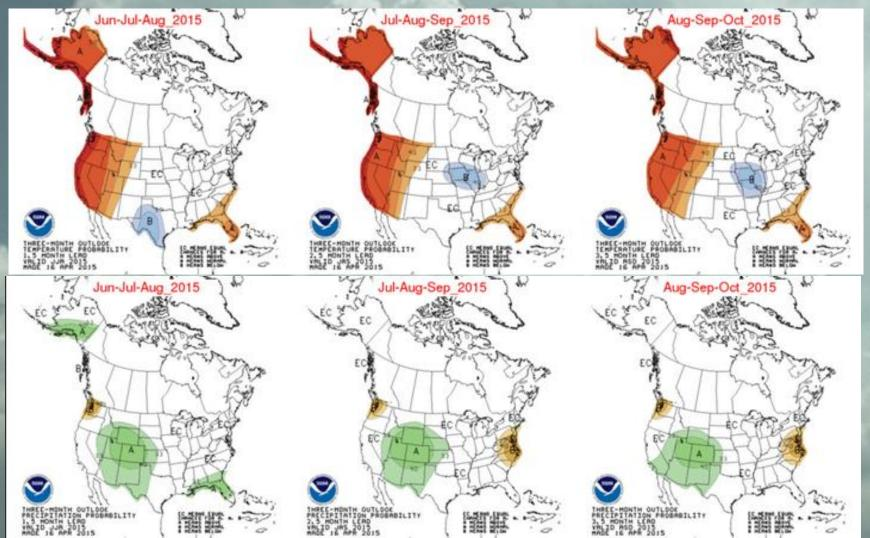


- More precipitation in the Southeast
- Cooler than normal temperatures in the Southeast



Seasonal Outlook







Outlook Updates





ENSO Alert System Status: El Niño Advisory

- El Niño conditions are present.*
- Positive equatorial sea surface temperature (SST) anomalies continue across most of the Pacific Ocean.
- There is an approximately 70% chance that El Niño conditions will continue through Northern Hemisphere summer 2015, and a greater than 60% chance it will last through autumn.*
- No strong signal for above normal rainfall over the next few months.